

Friday 7 June 2013 - Afternoon A2 GCE GEOGRAPHY

F763/01/I/2 Global Issues

INSERT 2 - RESOURCE BOOKLET

F721790613*

Duration: 2 hours 30 minutes

INFORMATION FOR CANDIDATES


This document consists of 8 pages. Any blank pages are indicated.

INSTRUCTION TO EXAMS OFFICER/INVIGILATOR

Do not send this Insert for marking; it should be retained in the centre or recycled.
 Please contact OCR Copyright should you wish to re-use this document.

Earth hazards

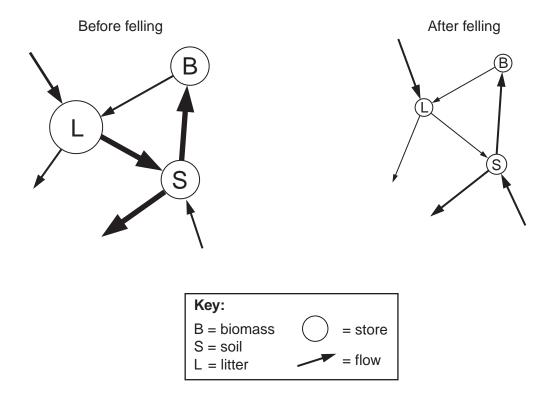
Fig. 1



Ecosystems and environments under threat

Fig. 2

Nutrient cycles before and after tree felling in an area of forest



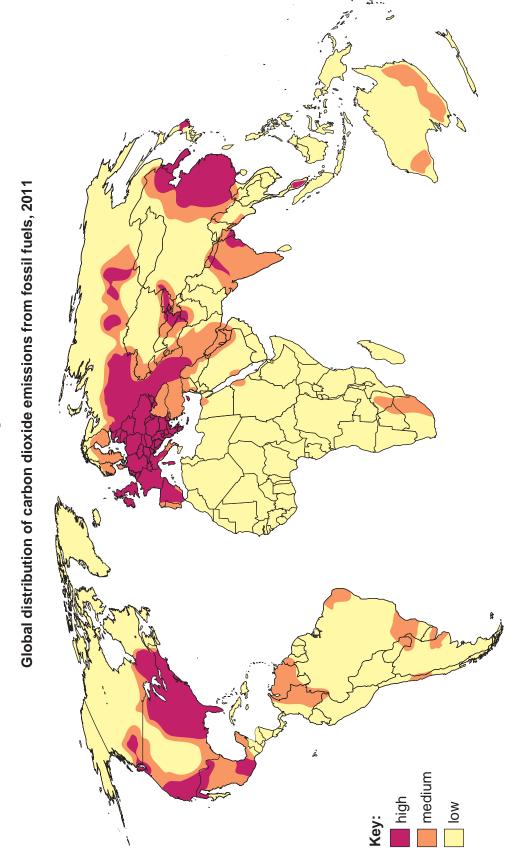
Arrow widths indicate the nutrient flow as a proportion of the amount stored in the biomass, soil or litter.

Circle size indicates the size of nutrient store in the biomass, soil or litter.

1

Climatic hazards

Fig. 3



5

Population and resources

Fig. 4

An extract adapted from a text on population and resources

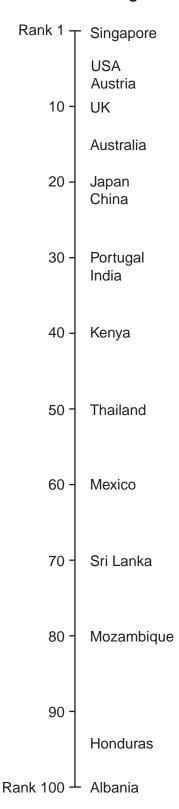
As human populations and their expectations grow, demand for resources also grows. This can be seen at a variety of scales from the individual person through to national and supra-national governments and organisations. History is littered with examples of where demand for resources led to such a rapid rate of exploitation that supply could not be maintained, such as over-cultivation of soils or groundwater abstraction in some regions, for example. However, the relationship between resource demand and supply is receiving increasing attention.

6

Globalisation

Fig. 5

Global rankings of selected countries according to an index of globalisation*, 2011

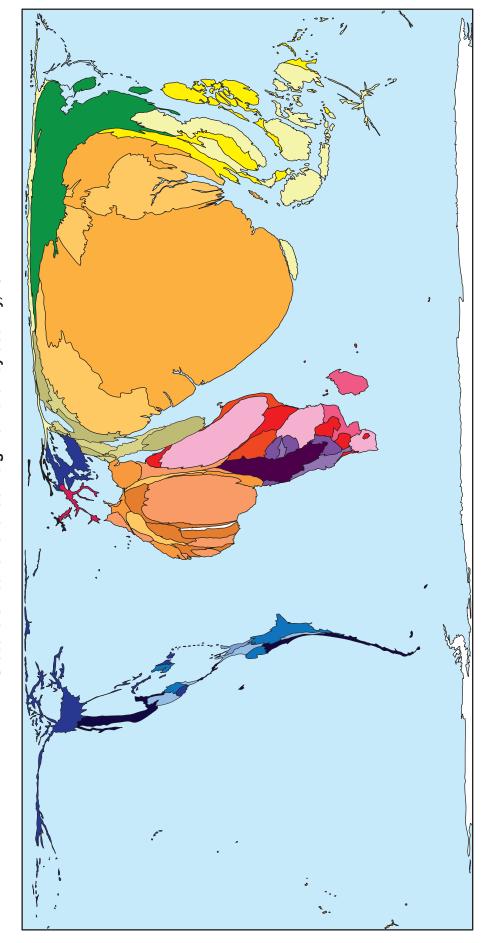


^{*}Rankings based on an index of globalisation using factors including level of trade, number of international tourists, number of foreign embassies.

Development and inequalities

Fig. 6

Global distribution of underweight children by country, 2011



The size of each country represents the proportion of all underweight children (under 5 years old) in the world that live in that country. Colours are used to distinguish between different countries.



Copyright Information

OCR is committed to seeking permission to reproduce all third-party content that it uses in its assessment materials. OCR has attempted to identify and contact all copyright holders whose work is used in this paper. To avoid the issue of disclosure of answer-related information to candidates, all copyright acknowledgements are reproduced in the OCR Copyright Acknowledgements Booklet. This is produced for each series of examinations and is freely available to download from our public website (www.ocr.org.uk) after the live examination series.

If OCR has unwittingly failed to correctly acknowledge or clear any third-party content in this assessment material, OCR will be happy to correct its mistake at the earliest possible opportunity.

For queries or further information please contact the Copyright Team, First Floor, 9 Hills Road, Cambridge CB2 1GE.

OCR is part of the Cambridge Assessment Group; Cambridge Assessment is the brand name of University of Cambridge Local Examinations Syndicate (UCLES), which is itself a department of the University of Cambridge.